



TSV Core Village Revitalization

Conceptual Plan Presentation

EXISTING CHARACTER











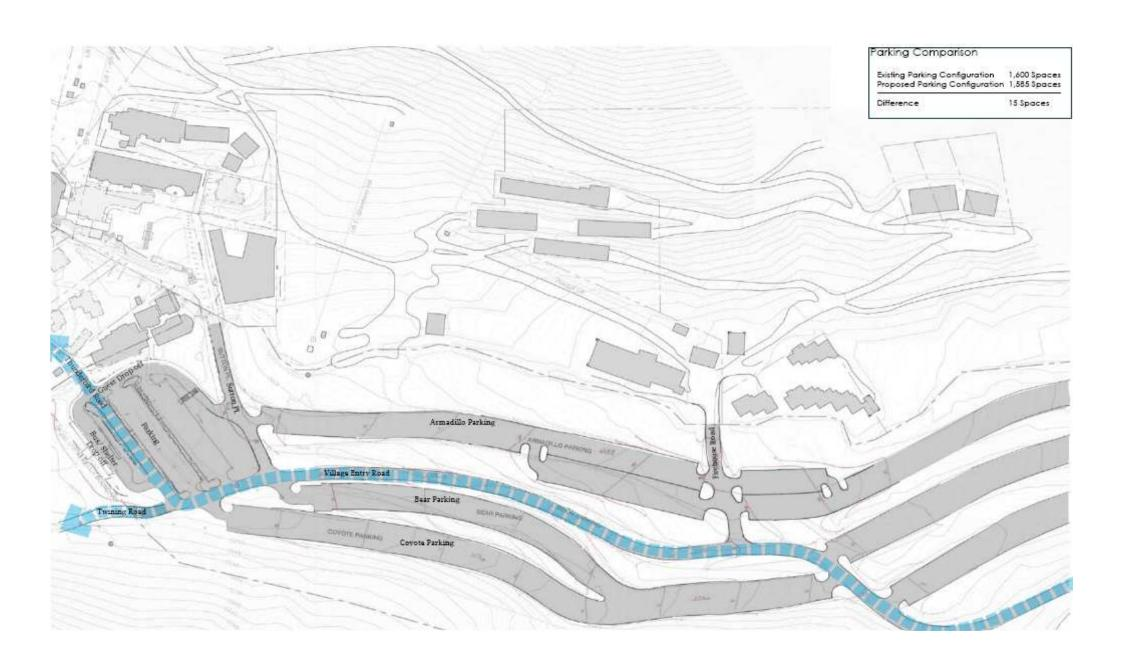


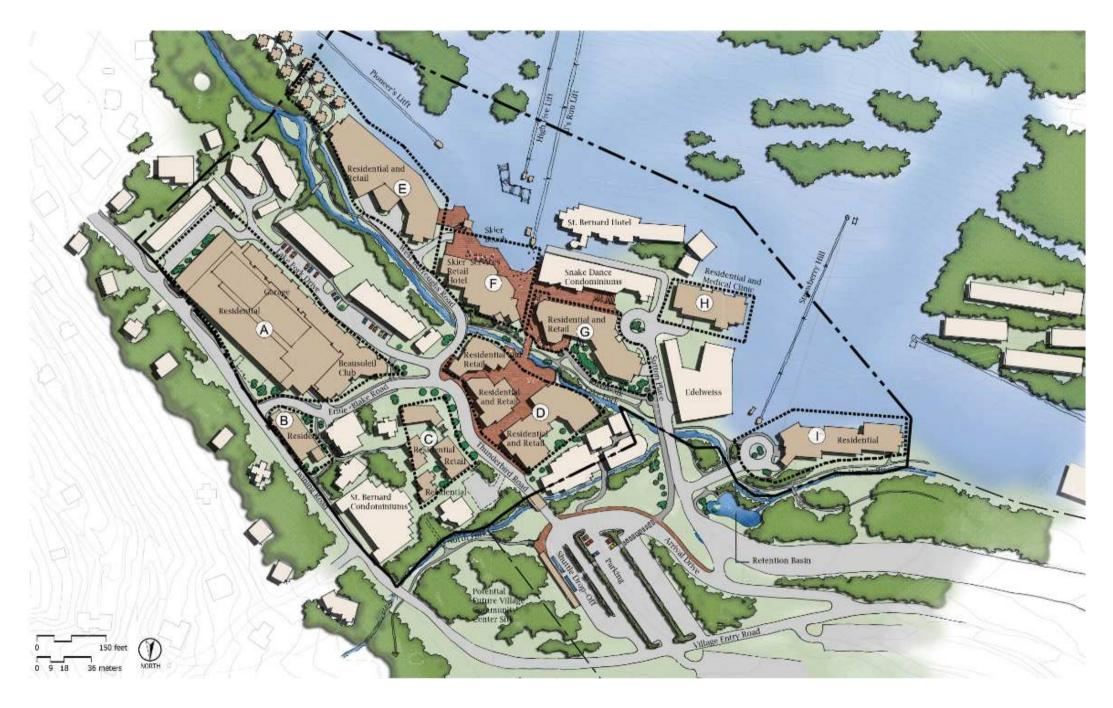






VILLAGE ENTRY ROAD, ARRIVAL / DROP-OFF AND PARKING





















VILLAGE CHARACTER - PLAZA AND PEDESTRIAN WAYS














VILLAGE CHARACTER - PLAZA AND PEDESTRIAN WAYS

















The proposed land uses and infrastructure improvements depicted on this plan are subject to review and modification by the Village of Taos Ski Valley and the respective property owners ... and thus subject to change without notice. This plan should not be relied upon as an accurate depiction of the final development or infrastructure for the Core Village at Taos Ski Valley.





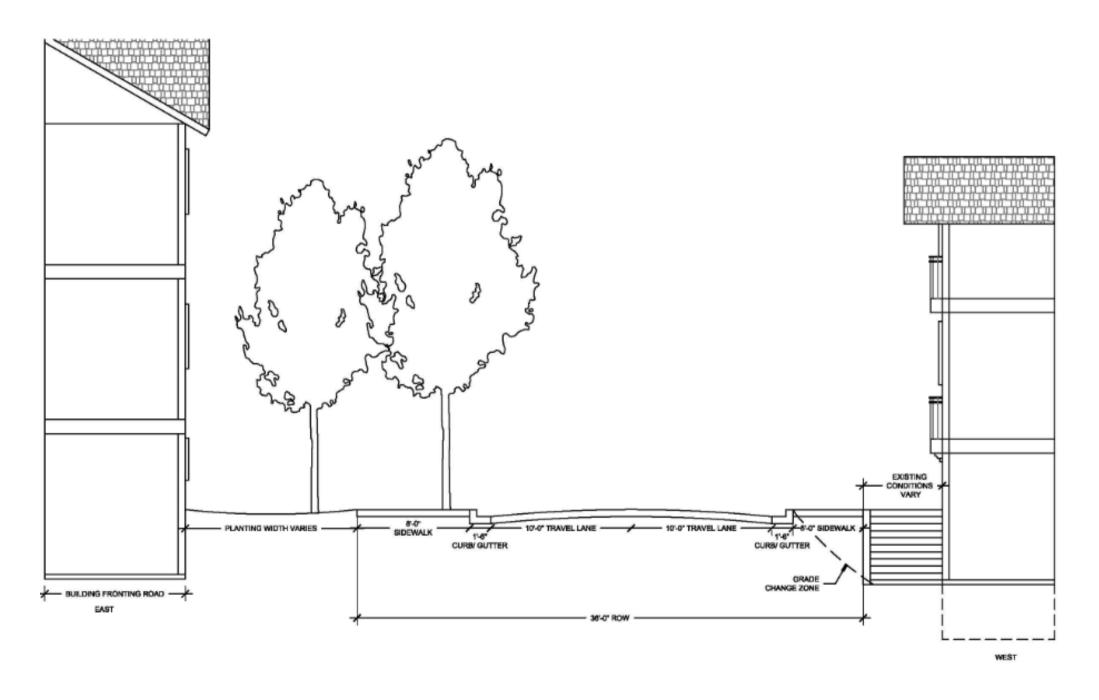


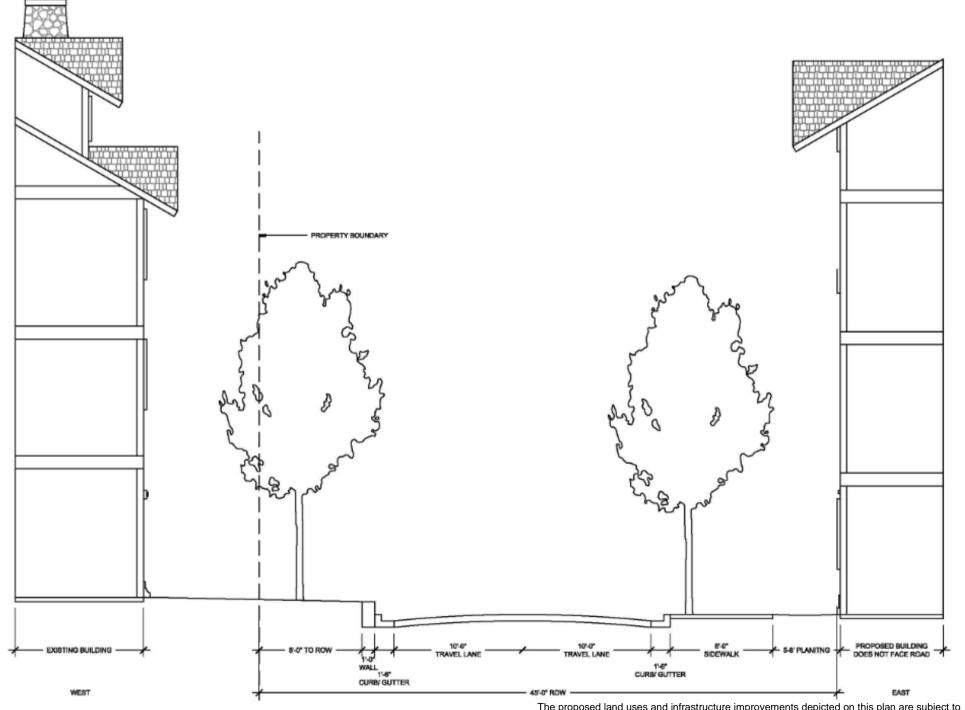


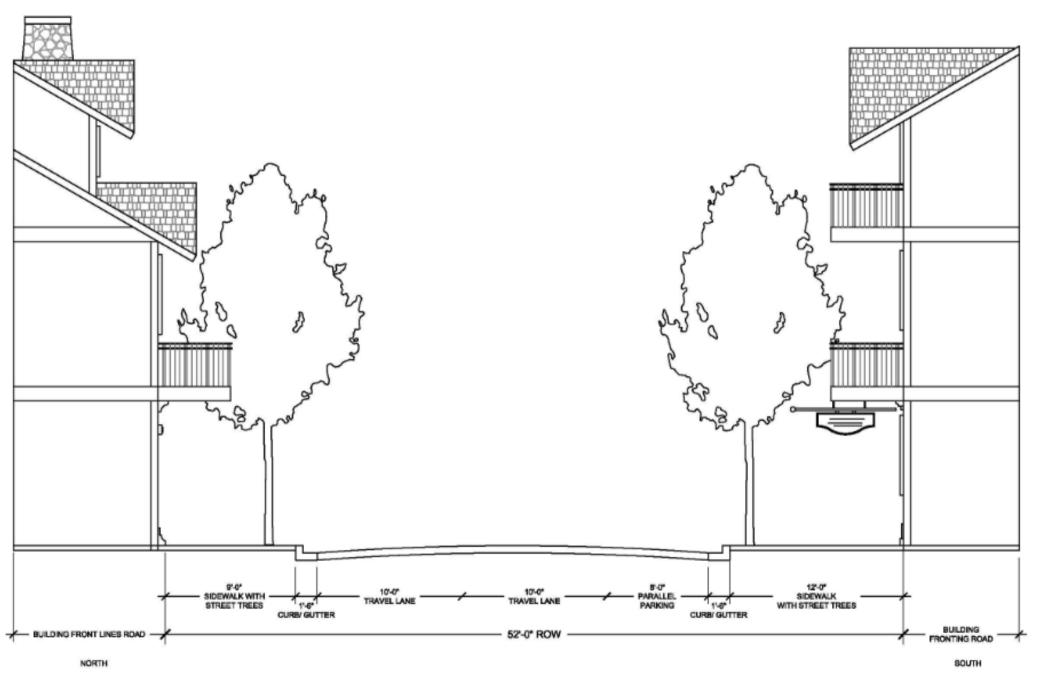
CORE VILLAGE LAND USE DIAGRAM



TAOS SKI VALLEY CORE VILLAGE REVITALIZATION







WEST BURROUGHS ROAD CROSS-SECTION

